## Gloucestershire's Local Transport Plan 2015-31


## A reliable transport network providing door to door travel choices

Planning Policy Sub Committee
Gloucester City Council
Wednesday 4<sup>th</sup> March 2015, Gloucester



### Agenda

- 1) Local Transport Plan Review Process
- 2) Local Transport Plan Consultation proposed initiatives



2011





2015




### What has changed since the LTP3's adoption?

- The Localism Agenda has reduced role of GCC in allocating funding
- The Local Enterprise Partnership negotiated with Government and a 'deal' was struck over delivery of the Strategic Economic Plan (SEP)

#### For Transport

- •£9.8m allocation determined by the Gloucestershire Local Transport Board
- •£21.6m award for transport infrastructure schemes identified in SEP
- •£14.1m commitment for the Elmbridge Transport Scheme





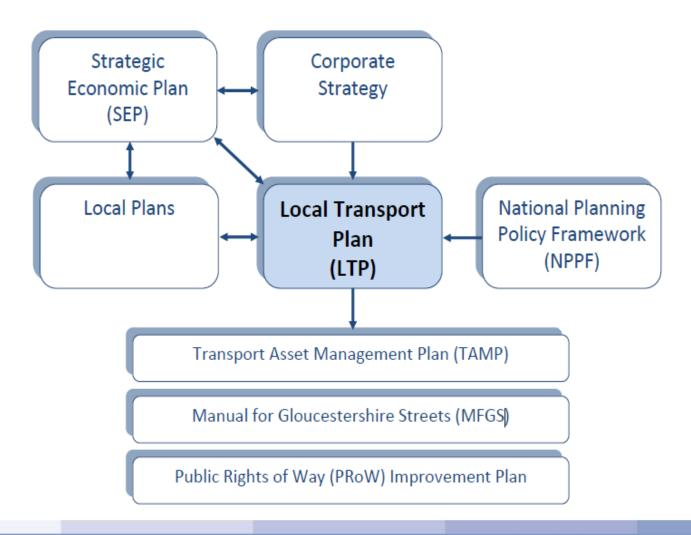
### The LTP review aims to provide:

- A strong evidence led document that focuses on improving Gloucestershire as a place to live, work and invest
- With a clear logic linking Vision Objectives Policies Strategies

- A document that will help inform –
- Future Strategic Economic Plans
- Local / City / Neighbourhood Plans
- Developer negotiations CIL / S.106
- Future challenge style funding bids
- Access additional funding from non-traditional forms of finance Health, Technology etc



### LTP Strategic Context





#### **Consultation Process**

#### Phase 1 - Stakeholder Information Sharing Event – July 2014

Outputs provided a clear indication of the perceived purpose of the LTP:

'To tackle traffic congestion in Gloucestershire's city, towns and villages'

 The LTP should also provide clearer guidance on how it will support local communities

#### Phase 2 - Stakeholder Workshops - October 2014

- 8 workshops 160 stakeholders 105 different organisations
- Each session was highly interactive with stakeholders discussing their transport 'issues' before being invited to share their 'ideas'
- 803 issues were raised and 712 ideas were generated
- Feedback from the workshops has been very positive.



## Key stages of the Review Process

Stage	Task	Status of task
1	Evidence Base review	Completed
2	Issues consultation	Completed
3	Strategy / Policy Development	Completed
4	Public Consultation	Ongoing – Feb – March 2015
5	Finalisation of Plan	June 2015
6	Formal adoption	Sept 2015



#### LTP Review Consultation Process

- The public consultation is open up until the 27<sup>th</sup> March
- Electronic based consultation, but paper copies of the survey and a free-post envelope can be requested
- Views are requested on:
- Link and Place Highway Hierarchy
- Advisory Freight Map
- LTP Policies
- Proposed initiatives
- Removal of historic schemes
- Transport Asset Management Plan





#### Central Severn Vale CPS - Initiatives

- Gloucestershire has been split into separate travel corridors replacing administrative based strategies
- Gloucester sits in the Central Severn Vale Connecting Place Strategy
- We have Split this CPS area into 11 different Areas of Interest –
- 5 areas relate specifically to Gloucester
- Many of the initiatives stem from the emerging JCS Transport
   Strategy which is subject to ongoing assessment
- Much work is outstanding and this needs to be completed and agreed by stakeholders before being finalised (JCS + Highways Agency and GCC as Highway Authorities)



#### **Area Wide - Initiatives**

Mode	Proposal
Active Travel	<ul> <li>Schemes to complete the gaps in existing cycle network (JCS)</li> <li>Improved cycle information / route finding cycle parking and storage (JCS)</li> </ul>
Bus	<ul> <li>Upgrade of facilities (RTPI, shelters, Flags and information)</li> <li>Introduction of Multi-operator SMART bus ticket</li> <li>Development of Multimodal Interchanges</li> </ul>
Freight	Sign up to Freight Gateway platform
Highway	<ul> <li>Ongoing delivery of prioritised road safety improvements</li> <li>Installation of Electric cars and bikes charging points</li> </ul>
Thinktravel	<ul> <li>Thinktravel marketing – promoting travel choice awareness</li> <li>Travel Planning (work place, personalised, school (JCS)</li> </ul>



## **Gloucester - City Centre initiatives**

Mode	Proposal
Bus	<ul><li>Bus priority on Bruton Way Gloucester (SEP)</li><li>Gloucester Bus Station rebuild (SEP)</li></ul>
Highways	<ul> <li>Southgate Street to St Ann's Way Installation of MOVA signals with bus priority (JCS)</li> </ul>
Rail	Gloucester Railway Station enhancement
Thinktravel	Gloucester Railway Station Travel Plan



# Gloucester - Inner Ring Road (A38 / A430 / M5 Junction 12) initiatives

Mode	Proposal
Active Travel	<ul> <li>St Barnabas Roundabout - access improvements (SEP)</li> <li>A417 - Westgate Gyratory – access improvements</li> </ul>
Bus	<ul> <li>Abbeymead and Metz Way Corridor improvements (SEP)</li> <li>Innsworth Lane and Oxstalls Lane – bus priority (signals)</li> </ul>
Highways	<ul> <li>A430 dualling between St. Ann Way and Llanthony Road (SEP)</li> <li>Junction capacity improvements (JCS)         <ul> <li>A38 Estcourt Road / Barnwood Road roundabout</li> <li>A38 Kingsholm roundabout</li> <li>A38 Tewkesbury Road / Longford roundabout</li> <li>M5 Junction 12 phase 2 – junction capacity improvement</li> </ul> </li> </ul>
Rail	New Railway station at Hunts Grove (subject to feasibility)



## Gloucester - Northern Bypass (A40) initiatives

Mode	Proposal
Highways	<ul> <li>Elmbridge Transport Scheme Phase 1 – Highway improvements (SEP)</li> <li>Elmbridge Transport Scheme Phase 2 - Park &amp; Ride scheme with associated bus priority measures (SEP)</li> <li>A40 new junction between Elmbridge Roundabout and Longford Roundabout to serve as the primary access to new development (JCS)</li> <li>A40 Longford Roundabout – signalise part / all junction on part time basis (JCS)</li> </ul>



## Gloucester - Brockworth Bypass (A417) initiatives

Mode	Proposal
Highways	<ul> <li>A417 - Brockworth Bypass / A46 Shurdington Road junction signalising for off-slips (JCS)</li> </ul>
	<ul> <li>A417 Zoons Court Roundabout junction improvement</li> </ul>
Bus	<ul> <li>Hammond Way Bus Link - accessing Barnwood Business Park</li> </ul>



#### Does anyone have any Questions?

Who to speak to after today - Feedback to go to:

**Ben Watts** 

Strategic Planning

Gloucestershire County Council

Shire Hall, Westgate Street, Gloucester

GL1 2TH

Tel: 01452 426771

Email: ben.watts@gloucestershire.gov.uk

